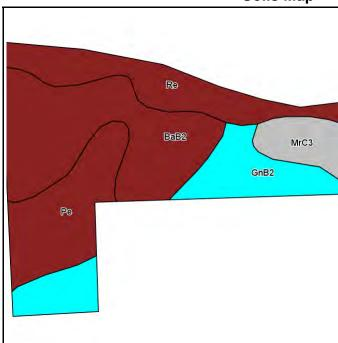
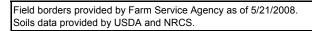

## Soils Map







State: Indiana
County: De Kalb
Location: 25-33N-13E
Township: Jackson
Acres: 11.4
Date: 4/18/2013





Code	Soil Description	ACTES	Percent of field	Non-Irr Class Legend	Non-Irr Class	Corn	Corn silage	Grass legume hay	Pasture	Soybeans	Winter wheat
BaB2	Blount silt loam, 1 to 4 percent slopes, eroded	4	35.1%		lle	135	19	4.5	8.9	44	61
GnB2	Glynwood loam, 3 to 6 percent slopes, eroded	2.2	19.4%		IIIe	125	18	4.1	8.3	44	56
Pe	Pewamo silty clay	2.2	19.3%		llw	155	22	5.1	10.2	42	62
Re	Rensselaer loam	2.1	18.7%		llw	175	24	5.8	11.6	49	70
MrC3	Morley silty clay loam, 6 to 12 percent slopes, severely eroded	0.9	7.5%		IVe	105	16	3.5	6.9	37	47
Weighted Average						142.1	20.1	4.7	9.4	44	60.9